APPENDIX I – NOISE ASSESSMENT

EXISTING WEEKDAY

Intersection	NBU	NBL	NBT	NBR	SBU	SBL	SBT	SBR	EBU	EBL	EBT	EBR	WBU	WBL	WBT	WBR
6. Elk Grove Boulevard / Big Horn Boulevard	1	77	92	188	1	182	255	199	64	135	1235	78	7	275	1574	197
7. Elk Grove Boulevard / Laguna Springs Drive	2	69	70	132	0	138	66	142	10	95	1398	27	3	109	1726	72
15. Big Horn Boulevard / Civic Center Drive	0	12	278	7	2	3	478	126	0	66	45	15	0	4	41	12
16. Laguna Springs Drive / Civic Center Drive	0	20	208	0	0	0	166	38	0	65	0	12	0	0	0	0
17. Big Horn Boulevard / Denali Circle	0	6	252	0	0	0	440	57	0	45	0	4	0	0	0	0
18. Big Horn Boulevard / Lotz Parkway	0	12	166	62	0	88	303	53	0	44	18	2	2	60	23	48
19. Laguna Springs Drive / Lotz Parkway	0	29	87	6	2	3	57	54	17	69	9	6	0	6	15	16

112

135



ELK GROVE BLVD, WEST OF BIG HORN BLVD ELK GROVE BLVD, EAST OF BIG HORN BLVD ELK GROVE BLVD, WEST OF LAGUNA SPRINGS DR ELK GROVE BLVD, EAST OF LAGUNA SPRINGS DR LAGUNA SPRINGS DR, NORTH OF ELK GROVE BLVD LAGUNA SPRINGS DR, SOUTH OF ELK GROVE BLVD LAGUNA SPRINGS DR, NORTH OF CIVIC CENTER DR LAGUNA SPRINGS DR, SOUTH OF CIVIC CENTER DR LAGUNA SPRINGS DR, NORTH OF LOTZ PARKWAY LAGUNA SPRINGS DR, SOUTH OF LOTZ PARKWAY LOTZ PARKWAY, EAST OF BIG HORN LOTZ PARKWAY, WEST OF LAGUNA SPRINGS DR LOTZ PARKWAY, EAST OF LAGUNA SPRINGS DR BIG HORN BLVD, SOUTH OF ELK GROVE BLVD BIG HORN BLVD, NORTH OF CIVIC CENTER DR BIG HORN BLVD, SOUTH OF CIVIC CENTER DR BIG HORN BLVD, SOUTH OF LOTZ PARKWAY CIVIC CENTER, WEST OF BIG HORN BLVD CIVIC CENTER, EAST OF BIG HORN BLVD CIVIC CENTER, WEST OF LAGUNA SPRINGS DR

		AVG ADT
PKHR VOL	ROAD SEGMENT AVERAGE PKHR VOLUMES	SEG. VOL.
3284	ELK GROVE BLVD, WEST OF BIG HORN BLVD	32,840
3658	ELK GROVE BLVD, BIG HORN BLVD TO LAGUNA SPRINGS DR	35,605
3463		
3578	ELK GROVE BLVD, EAST OF LAGUNA SPRINGS DR	35,780
583	LAGUNA SPRINGS DR, NORTH OF ELK GROVE BLVD	5,830
475	LAGUNA SPRINGS DR, ELK GROVE BLVD TO CIVIC CENTER DR	4,495
424		
406	LAGUNA SPRINGS DR, CIVIC CENTER DR TO LOTZ PARKWAY	3,470
288		
191	LAGUNA SPRINGS DR, SOUTH OF LOTZ PARKWAY	1,910
301	LOTZ PARKWAY, BIG HORN BLVD TO LAGUNA SPRINGS DR	2,500
199		<u> </u>
55	LOTZ PARKWAY, EAST OF LAGUNA SPRINGS DR	550
966	BIG HORN BLVD, ELK GROVE BLVD TO CIVIC CENTER DR	9,655
965		<u> </u>
794	BIG HORN BLVD, CIVIC CENTER DR TO DENALI CIRCLE	3,970
605	BIG HORN BLVD, SOUTH OF LOTZ PARKWAY	6,050
305	CIVIC CENTER, WEST OF BIG HORN BLVD	3,050
112	CIVIC CENTER, BIG HORN BLVD TO LAGUNA SPRINGS DR	124

EXISTING SATURDAY

Intersection	NBU	NBL	NBT	NBR	SBU	SBL	SBT	SBR	EBU	EBL	EBT	EBR	WBU	WBL	WBT	WBR
6. Elk Grove Boulevard / Big Horn Boulevard	1	50	158	235	7	161	118	118	79	187	1210	34	15	154	933	127
7. Elk Grove Boulevard / Laguna Springs Drive	0	6	27	89	0	64	19	60	10	74	1529	16	8	40	1181	87
15. Big Horn Boulevard / Civic Center Drive	0	2	337	11	0	2	228	77	0	105	50	2	0	1	15	3
16. Laguna Springs Drive / Civic Center Drive	0	10	73	0	1	0	64	20	0	59	0	11	0	0	0	0
17. Big Horn Boulevard / Denali Circle	0	0	0	0	0	0	0	0	0	0	0	0	0	0	0	0
18. Big Horn Boulevard / Lotz Parkway	0	6	232	56	0	53	144	23	0	49	10	8	5	30	8	13
19. Laguna Springs Drive / Lotz Parkway	0	7	20	1	0	3	22	35	8	51	12	5	0	2	9	2



ELK GROVE BLVD, WEST OF BIG HORN BLVD ELK GROVE BLVD, EAST OF BIG HORN BLVD ELK GROVE BLVD, WEST OF LAGUNA SPRINGS DR ELK GROVE BLVD, EAST OF LAGUNA SPRINGS DR LAGUNA SPRINGS DR, NORTH OF ELK GROVE BLVD LAGUNA SPRINGS DR, SOUTH OF ELK GROVE BLVD LAGUNA SPRINGS DR, NORTH OF CIVIC CENTER DR LAGUNA SPRINGS DR, SOUTH OF CIVIC CENTER DR LAGUNA SPRINGS DR, NORTH OF LOTZ PARKWAY LAGUNA SPRINGS DR, SOUTH OF LOTZ PARKWAY LOTZ PARKWAY, EAST OF BIG HORN LOTZ PARKWAY, WEST OF LAGUNA SPRINGS DR LOTZ PARKWAY, EAST OF LAGUNA SPRINGS DR BIG HORN BLVD, SOUTH OF ELK GROVE BLVD BIG HORN BLVD, NORTH OF CIVIC CENTER DR BIG HORN BLVD, SOUTH OF CIVIC CENTER DR BIG HORN BLVD, SOUTH OF LOTZ PARKWAY CIVIC CENTER, WEST OF BIG HORN BLVD CIVIC CENTER, EAST OF BIG HORN BLVD CIVIC CENTER, WEST OF LAGUNA SPRINGS DR

_			3
			AVG ADT
	PKHR VOL	ROAD SEGMENT AVERAGE PKHR VOLUMES	SEG. VOL.
	2577	ELK GROVE BLVD, WEST OF BIG HORN BLVD	25,770
	2835	ELK GROVE BLVD, BIG HORN BLVD TO LAGUNA SPRINGS DR	28,575
	2880		
	2998	ELK GROVE BLVD, EAST OF LAGUNA SPRINGS DR	29,980
	331	LAGUNA SPRINGS DR, NORTH OF ELK GROVE BLVD	3,310
	197	LAGUNA SPRINGS DR, ELK GROVE BLVD TO CIVIC CENTER DR	1,830
	169		
	158	LAGUNA SPRINGS DR, CIVIC CENTER DR TO LOTZ PARKWAY	1,455
	133		_
	57	LAGUNA SPRINGS DR, SOUTH OF LOTZ PARKWAY	570
	175	LOTZ PARKWAY, BIG HORN BLVD TO LAGUNA SPRINGS DR	1,510
	127		
	29	LOTZ PARKWAY, EAST OF LAGUNA SPRINGS DR	290
	750	BIG HORN BLVD, ELK GROVE BLVD TO CIVIC CENTER DR	7,510
	752		
	581	BIG HORN BLVD, CIVIC CENTER DR TO DENALI CIRCLE	2,905
	476	BIG HORN BLVD, SOUTH OF LOTZ PARKWAY	4,760
	251	CIVIC CENTER, WEST OF BIG HORN BLVD	2,510
	82	CIVIC CENTER, BIG HORN BLVD TO LAGUNA SPRINGS DR	91

EXISTING PLUS PROJECT - WEEKDAY

lutama atian	NBU	NIDI	NDT	NDD	CDII	CDI	CDT	CDD	EBU	EDI	EDT	EDD	MANDII	MANDE	MOT	MANDE
Intersection	NBU	NBL	NBT	NBR	SBU	SBL	SBT	SBR	EBU	EBL	EBT	EBR	WBU	WBL	WBT	WBR
6. Elk Grove Boulevard / Big Horn Boulevard	1	116	108	237	1	182	210	199	64	135	1220	96	7	256	1574	197
7. Elk Grove Boulevard / Laguna Springs Drive	2	69	75	165	0	138	71	142	10	95	1447	27	3	140	1771	72
15. Big Horn Boulevard / Civic Center Drive	0	12	381	7	2	3	574	126	0	66	68	15	0	4	66	12
16. Laguna Springs Drive / Civic Center Drive	0	20	220	0	0	0	177	62	0	91	0	12	0	0	0	0
17. Big Horn Boulevard / Denali Circle	0	6	252	18	0	96	440	57	0	45	2	4	0	19	2	103
18. Big Horn Boulevard / Lotz Parkway	0	12	172	62	0	100	310	53	0	44	18	2	2	60	23	59
19. Laguna Springs Drive / Lotz Parkway	0	29	87	6	2	3	57	65	17	81	9	6	0	6	15	16



ELK GROVE BLVD, WEST OF BIG HORN BLVD ELK GROVE BLVD, EAST OF BIG HORN BLVD ELK GROVE BLVD, WEST OF LAGUNA SPRINGS DR ELK GROVE BLVD, EAST OF LAGUNA SPRINGS DR LAGUNA SPRINGS DR, NORTH OF ELK GROVE BLVD LAGUNA SPRINGS DR, SOUTH OF ELK GROVE BLVD LAGUNA SPRINGS DR, NORTH OF CIVIC CENTER DR LAGUNA SPRINGS DR, SOUTH OF CIVIC CENTER DR LAGUNA SPRINGS DR, NORTH OF LOTZ PARKWAY LAGUNA SPRINGS DR, SOUTH OF LOTZ PARKWAY LOTZ PARKWAY, EAST OF BIG HORN LOTZ PARKWAY, WEST OF LAGUNA SPRINGS DR LOTZ PARKWAY, EAST OF LAGUNA SPRINGS DR BIG HORN BLVD, SOUTH OF ELK GROVE BLVD BIG HORN BLVD, NORTH OF CIVIC CENTER DR BIG HORN BLVD, SOUTH OF CIVIC CENTER DR BIG HORN BLVD, SOUTH OF LOTZ PARKWAY CIVIC CENTER, WEST OF BIG HORN BLVD CIVIC CENTER, EAST OF BIG HORN BLVD CIVIC CENTER, WEST OF LAGUNA SPRINGS DR

		AVG ADT
PKHR VOL	ROAD SEGMENT AVERAGE PKHR VOLUMES	SEG. VOL.
3308	ELK GROVE BLVD, WEST OF BIG HORN BLVD	33,080
3673	ELK GROVE BLVD, BIG HORN BLVD TO LAGUNA SPRINGS DR	36,150
3557		
3736	ELK GROVE BLVD, EAST OF LAGUNA SPRINGS DR	37,360
593	LAGUNA SPRINGS DR, NORTH OF ELK GROVE BLVD	5,930
549	LAGUNA SPRINGS DR, ELK GROVE BLVD TO CIVIC CENTER DR	5,100
471		
429	LAGUNA SPRINGS DR, CIVIC CENTER DR TO LOTZ PARKWAY	3,700
311		
191	LAGUNA SPRINGS DR, SOUTH OF LOTZ PARKWAY	1,910
324	LOTZ PARKWAY, BIG HORN BLVD TO LAGUNA SPRINGS DR	2,730
222		
55	LOTZ PARKWAY, EAST OF LAGUNA SPRINGS DR	550
1024	BIG HORN BLVD, ELK GROVE BLVD TO CIVIC CENTER DR	10,940
1164		
993	BIG HORN BLVD, CIVIC CENTER DR TO DENALI CIRCLE	4,965
618	BIG HORN BLVD, SOUTH OF LOTZ PARKWAY	6,180
353	CIVIC CENTER, WEST OF BIG HORN BLVD	3,530

CIVIC CENTER, BIG HORN BLVD TO LAGUNA SPRINGS DR

160

185

EXISTING PLUS PROJECT - SATURDAY

									1		-	-		1		
Intersection	NBU	NBL	NBT	NBR	SBU	SBL	SBT	SBR	EBU	EBL	EBT	EBR	WBU	WBL	WBT	WBR
6. Elk Grove Boulevard / Big Horn Boulevard	1	92	175	289	7	161	157	118	79	187	1210	128	15	274	933	127
7. Elk Grove Boulevard / Laguna Springs Drive	0	6	33	126	0	64	32	60	10	74	1583	16	8	122	1301	87
15. Big Horn Boulevard / Civic Center Drive	0	2	451	11	0	2	481	77	0	105	110	2	0	1	42	3
16. Laguna Springs Drive / Civic Center Drive	0	10	87	0	1	0	94	84	0	88	0	11	0	0	0	0
17. Big Horn Boulevard / Denali Circle	0	5	289	47	0	253	208	23	0	61	4	12	0	21	2	114
18. Big Horn Boulevard / Lotz Parkway	0	6	249	56	0	67	152	23	0	49	10	8	5	30	8	43
19. Laguna Springs Drive / Lotz Parkway	0	7	20	1	0	3	22	65	8	65	12	5	0	2	9	2



ELK GROVE BLVD, WEST OF BIG HORN BLVD ELK GROVE BLVD, EAST OF BIG HORN BLVD ELK GROVE BLVD, WEST OF LAGUNA SPRINGS DR ELK GROVE BLVD, EAST OF LAGUNA SPRINGS DR LAGUNA SPRINGS DR, NORTH OF ELK GROVE BLVD LAGUNA SPRINGS DR, SOUTH OF ELK GROVE BLVD LAGUNA SPRINGS DR, NORTH OF CIVIC CENTER DR LAGUNA SPRINGS DR, SOUTH OF CIVIC CENTER DR LAGUNA SPRINGS DR, NORTH OF LOTZ PARKWAY LAGUNA SPRINGS DR, SOUTH OF LOTZ PARKWAY LOTZ PARKWAY, EAST OF BIG HORN LOTZ PARKWAY, WEST OF LAGUNA SPRINGS DR LOTZ PARKWAY, EAST OF LAGUNA SPRINGS DR BIG HORN BLVD, SOUTH OF ELK GROVE BLVD BIG HORN BLVD, NORTH OF CIVIC CENTER DR BIG HORN BLVD, SOUTH OF CIVIC CENTER DR BIG HORN BLVD, SOUTH OF LOTZ PARKWAY CIVIC CENTER, WEST OF BIG HORN BLVD CIVIC CENTER, EAST OF BIG HORN BLVD CIVIC CENTER, WEST OF LAGUNA SPRINGS DR

		AVG ADT
PKHR VOL	ROAD SEGMENT AVERAGE PKHR VOLUMES	SEG. VOL
2619	ELK GROVE BLVD, WEST OF BIG HORN BLVD	26,190
3009	ELK GROVE BLVD, BIG HORN BLVD TO LAGUNA SPRINGS DR	30,315
3054		•
3291	ELK GROVE BLVD, EAST OF LAGUNA SPRINGS DR	32,910
350	LAGUNA SPRINGS DR, NORTH OF ELK GROVE BLVD	3,500
335	LAGUNA SPRINGS DR, ELK GROVE BLVD TO CIVIC CENTER DR	3,060
277		
202	LAGUNA SPRINGS DR, CIVIC CENTER DR TO LOTZ PARKWAY	1,895
177		
57	LAGUNA SPRINGS DR, SOUTH OF LOTZ PARKWAY	570
219	LOTZ PARKWAY, BIG HORN BLVD TO LAGUNA SPRINGS DR	1,950
171		
29	LOTZ PARKWAY, EAST OF LAGUNA SPRINGS DR	290
1116	BIG HORN BLVD, ELK GROVE BLVD TO CIVIC CENTER DR	11,175
1119		
948	BIG HORN BLVD, CIVIC CENTER DR TO DENALI CIRCLE	4,740
501	BIG HORN BLVD, SOUTH OF LOTZ PARKWAY	5,010
338	CIVIC CENTER, WEST OF BIG HORN BLVD	3,380

CIVIC CENTER, BIG HORN BLVD TO LAGUNA SPRINGS DR

169

CUMULATIVE PLUS PROJECT - WEEKDAY

Intersection	NBL	NBT	NBR	SBL	SBT	SBR	EBL	EBT	EBR	WBL	WBT	WBR
6. Elk Grove Boulevard / Big Horn Boulevard	605	1129	326	190	1208	280	160	1290	392	422	1580	200
7. Elk Grove Boulevard / Laguna Springs Drive	230	355	1192	140	235	160	100	1446	190	849	1772	80
15. Big Horn Boulevard / Civic Center Drive	70	1739	40	110	1733	420	180	131	120	60	103	260
16. Laguna Springs Drive / Civic Center Drive	260	1362	0	0	1051	63	165	0	150	0	0	0
17. Big Horn Boulevard / Denali Circle	110	1710	34	83	1740	90	50	2	20	37	2	89
18. Big Horn Boulevard / Lotz Parkway	20	1146	310	599	1088	110	80	70	10	350	150	628
19. Laguna Springs Drive / Lotz Parkway	40	150	30	600	140	181	82	757	10	10	796	750



	INT	PKHR VOL
ELK GROVE BLVD, WEST OF BIG HORN BLVD	6	4307
ELK GROVE BLVD, EAST OF BIG HORN BLVD	6	4008
ELK GROVE BLVD, WEST OF LAGUNA SPRINGS DR	7	3898
ELK GROVE BLVD, EAST OF LAGUNA SPRINGS DR	7	5479
LAGUNA SPRINGS DR, NORTH OF ELK GROVE BLVD	7	1070
LAGUNA SPRINGS DR, SOUTH OF ELK GROVE BLVD	7	3051
LAGUNA SPRINGS DR, NORTH OF CIVIC CENTER DR	15	2641
LAGUNA SPRINGS DR, SOUTH OF CIVIC CENTER DR	15	2823
LAGUNA SPRINGS DR, NORTH OF LOTZ PARKWAY	19	1903
LAGUNA SPRINGS DR, SOUTH OF LOTZ PARKWAY	19	380
LOTZ PARKWAY, EAST OF BIG HORN	18	2107
LOTZ PARKWAY, WEST OF LAGUNA SPRINGS DR	19	1866
LOTZ PARKWAY, EAST OF LAGUNA SPRINGS DR	19	2943
BIG HORN BLVD, SOUTH OF ELK GROVE BLVD	6	4082
BIG HORN BLVD, NORTH OF CIVIC CENTER DR	15	4442
BIG HORN BLVD, SOUTH OF CIVIC CENTER DR	15	3762
BIG HORN BLVD, SOUTH OF LOTZ PARKWAY	18	2924
CIVIC CENTER, WEST OF BIG HORN BLVD	15	1024
CIVIC CENTER, EAST OF BIG HORN BLVD	15	704
CIVIC CENTER, WEST OF LAGUNA SPRINGS DR	16	638

	AVG AD
ROAD SEGMENT AVERAGE PKHR VOLUMES	SEG. VC
ELK GROVE BLVD, WEST OF BIG HORN BLVD	43,070
ELK GROVE BLVD, BIG HORN BLVD TO LAGUNA SPRINGS DR	39,530
ELK GROVE BLVD, EAST OF LAGUNA SPRINGS DR	54,790
LAGUNA SPRINGS DR, NORTH OF ELK GROVE BLVD	10,700
LAGUNA SPRINGS DR, ELK GROVE BLVD TO CIVIC CENTER DR	28,460
LAGUNA SPRINGS DR, CIVIC CENTER DR TO LOTZ PARKWAY	23,630
LAGUNA SPRINGS DR, SOUTH OF LOTZ PARKWAY	3,800
LOTZ PARKWAY, BIG HORN BLVD TO LAGUNA SPRINGS DR	19,865
LOTZ PARKWAY, EAST OF LAGUNA SPRINGS DR	29,430
BIG HORN BLVD, ELK GROVE BLVD TO CIVIC CENTER DR	42,620
BIG HORN BLVD, CIVIC CENTER DR TO DENALI CIRCLE	18,810
BIG HORN BLVD, SOUTH OF LOTZ PARKWAY	29,240
CIVIC CENTER, WEST OF BIG HORN BLVD	10,240
CIVIC CENTER, BIG HORN BLVD TO LAGUNA SPRINGS DR	671

CUMULATIVE PLUS PROJECT - SATURDAY

Intersection	NBL	NBT	NBR	SBL	SBT	SBR	EBL	EBT	EBR	WBL	WBT	WBR
6. Elk Grove Boulevard / Big Horn Boulevard	409	1940	400	170	751	170	220	1280	296	392	930	130
7. Elk Grove Boulevard / Laguna Springs Drive	20	146	815	60	83	70	80	1580	110	377	1292	100
15. Big Horn Boulevard / Civic Center Drive	10	2098	60	70	1009	260	290	176	20	20	55	70
16. Laguna Springs Drive / Civic Center Drive	130	484	0	0	440	80	157	0	140	0	0	0
17. Big Horn Boulevard / Denali Circle	90	1970	90	219	820	40	70	4	60	41	2	98
18. Big Horn Boulevard / Lotz Parkway	10	1623	280	371	529	50	90	40	40	180	50	207
19. Laguna Springs Drive / Lotz Parkway	10	30	10	600	50	140	64	1008	10	0	487	100



ELK GROVE BLVD, WEST OF BIG HORN BLVD ELK GROVE BLVD, EAST OF BIG HORN BLVD ELK GROVE BLVD, WEST OF LAGUNA SPRINGS DR ELK GROVE BLVD, EAST OF LAGUNA SPRINGS DR LAGUNA SPRINGS DR, NORTH OF ELK GROVE BLVD LAGUNA SPRINGS DR, SOUTH OF ELK GROVE BLVD LAGUNA SPRINGS DR, NORTH OF CIVIC CENTER DR LAGUNA SPRINGS DR, SOUTH OF CIVIC CENTER DR LAGUNA SPRINGS DR, NORTH OF LOTZ PARKWAY LAGUNA SPRINGS DR, SOUTH OF LOTZ PARKWAY LOTZ PARKWAY, EAST OF BIG HORN LOTZ PARKWAY, WEST OF LAGUNA SPRINGS DR LOTZ PARKWAY, EAST OF LAGUNA SPRINGS DR BIG HORN BLVD, SOUTH OF ELK GROVE BLVD BIG HORN BLVD, NORTH OF CIVIC CENTER DR BIG HORN BLVD, SOUTH OF CIVIC CENTER DR BIG HORN BLVD, SOUTH OF LOTZ PARKWAY CIVIC CENTER, WEST OF BIG HORN BLVD CIVIC CENTER, EAST OF BIG HORN BLVD CIVIC CENTER, WEST OF LAGUNA SPRINGS DR

PKHR VOL	ROAD SEGMENT AVERAGE PKHR VOLUMES
3305	ELK GROVE BLVD, WEST OF BIG HORN BLVD
3302	ELK GROVE BLVD, BIG HORN BLVD TO LAGUNA SPRINGS DR
3152	
4224	ELK GROVE BLVD, EAST OF LAGUNA SPRINGS DR
539	LAGUNA SPRINGS DR, NORTH OF ELK GROVE BLVD
1551	LAGUNA SPRINGS DR, ELK GROVE BLVD TO CIVIC CENTER DR
1161	
1194	LAGUNA SPRINGS DR, CIVIC CENTER DR TO LOTZ PARKWAY
984	
110	LAGUNA SPRINGS DR, SOUTH OF LOTZ PARKWAY
1128	LOTZ PARKWAY, BIG HORN BLVD TO LAGUNA SPRINGS DR
1719	
2205	LOTZ PARKWAY, EAST OF LAGUNA SPRINGS DR
4188	BIG HORN BLVD, ELK GROVE BLVD TO CIVIC CENTER DR
3797	
3217	BIG HORN BLVD, CIVIC CENTER DR TO DENALI CIRCLE
2662	BIG HORN BLVD, SOUTH OF LOTZ PARKWAY
811	CIVIC CENTER, WEST OF BIG HORN BLVD
451	CIVIC CENTER, BIG HORN BLVD TO LAGUNA SPRINGS DR

507

AVG ADT

SEG. VOL 33,050

32,270

42,240

5,390

13,560

10,890

1,100

14,235

22,050

39,925

16,085

26,620

8,110

SUMMARY OF PREDICTED TRAFFIC NOISE LEVELS

	CNEL @	DISTANCE TO	NOISE CONT	OURS (FEET)
EXISTING-WEEKDAY	50' NTLCL	70	65	60
ELK GROVE BLVD, WEST OF BIG HORN BLVD	70.44	108	307	960
ELK GROVE BLVD, BIG HORN BLVD TO LAGUNA SPRINGS DR	70.8	115	333	1041
ELK GROVE BLVD, EAST OF LAGUNA SPRINGS DR	70.82	116	334	1046
LAGUNA SPRINGS DR, NORTH OF ELK GROVE BLVD	59.82	0	0	77
LAGUNA SPRINGS DR, ELK GROVE BLVD TO CIVIC CENTER DR	58.69	0	0	63
LAGUNA SPRINGS DR, CIVIC CENTER DR TO LOTZ PARKWAY	57.57	0	0	137
LAGUNA SPRINGS DR, SOUTH OF LOTZ PARKWAY	54.98	0	0	0
LOTZ PARKWAY, BIG HORN BLVD TO LAGUNA SPRINGS DR	55.92	0	0	0
LOTZ PARKWAY, EAST OF LAGUNA SPRINGS DR	49.34	0	0	0
BIG HORN BLVD, ELK GROVE BLVD TO CIVIC CENTER DR	64.67	0	75	220
BIG HORN BLVD, SOUTH OF CIVIC CENTER DR	63.82	0	64	181
BIG HORN BLVD, SOUTH OF LOTZ PARKWAY	60.53	0	0	76
CIVIC CENTER, WEST OF BIG HORN BLVD	57.55	0	0	0
CIVIC CENTER, BIG HORN BLVD TO LAGUNA SPRINGS DR	43.64	0	0	0

	CNEL @	DISTANCE TO	NOISE CONTO	OURS (FEET)
EXISTING-SATURDAY	50' NTLCL	70	65	60
ELK GROVE BLVD, WEST OF BIG HORN BLVD	69.39	90	243	754
ELK GROVE BLVD, BIG HORN BLVD TO LAGUNA SPRINGS DR	69.84	97	269	836
ELK GROVE BLVD, EAST OF LAGUNA SPRINGS DR	70.05	101	281	877
LAGUNA SPRINGS DR, NORTH OF ELK GROVE BLVD	57.37	0	0	0
LAGUNA SPRINGS DR, ELK GROVE BLVD TO CIVIC CENTER DR	54.79	0	0	0
LAGUNA SPRINGS DR, CIVIC CENTER DR TO LOTZ PARKWAY	53.8	0	0	0
LAGUNA SPRINGS DR, SOUTH OF LOTZ PARKWAY	49.73	0	0	0
LOTZ PARKWAY, BIG HORN BLVD TO LAGUNA SPRINGS DR	53.73	0	0	0
LOTZ PARKWAY, EAST OF LAGUNA SPRINGS DR	46.56	0	0	0
BIG HORN BLVD, ELK GROVE BLVD TO CIVIC CENTER DR	63.58	0	61	172
BIG HORN BLVD, SOUTH OF CIVIC CENTER DR	59.46	0	0	72
BIG HORN BLVD, SOUTH OF LOTZ PARKWAY	59.48	0	0	61
CIVIC CENTER, WEST OF BIG HORN BLVD	56.71	0	0	0
CIVIC CENTER, BIG HORN BLVD TO LAGUNA SPRINGS DR	42.3	0	0	0

	CNEL @	DISTANCE TO	NOISE CONTO	OURS (FEET)
EXISTING PLUS PROJECT-WEEKDAY	50' NTLCL	70	65	60
ELK GROVE BLVD, WEST OF BIG HORN BLVD	70.48	109	310	967
ELK GROVE BLVD, BIG HORN BLVD TO LAGUNA SPRINGS DR	70.86	117	338	1057
ELK GROVE BLVD, EAST OF LAGUNA SPRINGS DR	71	120	349	1092
LAGUNA SPRINGS DR, NORTH OF ELK GROVE BLVD	59.9	0	0	78
LAGUNA SPRINGS DR, ELK GROVE BLVD TO CIVIC CENTER DR	59.24	0	0	69
LAGUNA SPRINGS DR, CIVIC CENTER DR TO LOTZ PARKWAY	57.85	0	0	0
LAGUNA SPRINGS DR, SOUTH OF LOTZ PARKWAY	54.98	0	0	0
LOTZ PARKWAY, BIG HORN BLVD TO LAGUNA SPRINGS DR	56.3	0	0	0
LOTZ PARKWAY, EAST OF LAGUNA SPRINGS DR	49.34	0	0	0
BIG HORN BLVD, ELK GROVE BLVD TO CIVIC CENTER DR	65.22	0	84	248
BIG HORN BLVD, SOUTH OF CIVIC CENTER DR	64.8	0	77	226
BIG HORN BLVD, SOUTH OF LOTZ PARKWAY	60.62	0	0	78
CIVIC CENTER, WEST OF BIG HORN BLVD	58.19	0	0	0
CIVIC CENTER, BIG HORN BLVD TO LAGUNA SPRINGS DR	45.09	0	0	0

	CNEL @	DISTANCE TO	NOISE CONTO	OURS (FEET)
NG PLUS PROJECT-SATURDAY	50' NTLCL	70	65	60
ELK GROVE BLVD, WEST OF BIG HORN BLVD	69.46	91	247	766
ELK GROVE BLVD, BIG HORN BLVD TO LAGUNA SPRINGS DR	70.1	102	284	887
ELK GROVE BLVD, EAST OF LAGUNA SPRINGS DR	70.45	108	308	962
LAGUNA SPRINGS DR, NORTH OF ELK GROVE BLVD	57.61	0	0	0
LAGUNA SPRINGS DR, ELK GROVE BLVD TO CIVIC CENTER DR	57.02	0	0	0
LAGUNA SPRINGS DR, CIVIC CENTER DR TO LOTZ PARKWAY	54.94	0	0	0
LAGUNA SPRINGS DR, SOUTH OF LOTZ PARKWAY	49.73	0	0	0
LOTZ PARKWAY, BIG HORN BLVD TO LAGUNA SPRINGS DR	54.84	0	0	0
LOTZ PARKWAY, EAST OF LAGUNA SPRINGS DR	46.56	0	0	0
BIG HORN BLVD, ELK GROVE BLVD TO CIVIC CENTER DR	65.31	0	85	254
BIG HORN BLVD, SOUTH OF CIVIC CENTER DR	64.59	0	74	216
BIG HORN BLVD, SOUTH OF LOTZ PARKWAY	59.71	0	0	64
CIVIC CENTER, WEST OF BIG HORN BLVD	58	0	0	0
CIVIC CENTER, BIG HORN BLVD TO LAGUNA SPRINGS DR	45.29	0	0	0

	CNEL @	DISTANCE TO	NOISE CONTO	OURS (FEET)
CUMULATIVE PLUS PROJECT-WEEKDAY	50' NTLCL	70	65	60
ELK GROVE BLVD, WEST OF BIG HORN BLVD	71.62	135	401	1259
ELK GROVE BLVD, BIG HORN BLVD TO LAGUNA SPRINGS DR	71.25	126	369	1155
ELK GROVE BLVD, EAST OF LAGUNA SPRINGS DR	72.67	168	508	1601
LAGUNA SPRINGS DR, NORTH OF ELK GROVE BLVD	62.46	0	0	134
LAGUNA SPRINGS DR, ELK GROVE BLVD TO CIVIC CENTER DR	66.71	0	114	349
LAGUNA SPRINGS DR, CIVIC CENTER DR TO LOTZ PARKWAY	65.9	0	96	290
LAGUNA SPRINGS DR, SOUTH OF LOTZ PARKWAY	57.96	0	0	0
LOTZ PARKWAY, BIG HORN BLVD TO LAGUNA SPRINGS DR	64.92	0	85	245
LOTZ PARKWAY, EAST OF LAGUNA SPRINGS DR	66.63	0	119	361
BIG HORN BLVD, ELK GROVE BLVD TO CIVIC CENTER DR	71.12	101	305	960
BIG HORN BLVD, SOUTH OF CIVIC CENTER DR	70.58	90	270	848
BIG HORN BLVD, SOUTH OF LOTZ PARKWAY	67.37	0	115	258
CIVIC CENTER, WEST OF BIG HORN BLVD	62.81	0	0	127
CIVIC CENTER, BIG HORN BLVD TO LAGUNA SPRINGS DR	50.98	0	0	0

	CNEL @	DISTANCE TO	NOISE CONTO	OURS (FEET)
CUMULATIVE PLUS PROJECT-SATURDAY	50' NTLCL	70	65	60
ELK GROVE BLVD, WEST OF BIG HORN BLVD	70.47	109	309	966
ELK GROVE BLVD, BIG HORN BLVD TO LAGUNA SPRINGS DR	70.37	107	302	944
ELK GROVE BLVD, EAST OF LAGUNA SPRINGS DR	71.54	133	393	1235
LAGUNA SPRINGS DR, NORTH OF ELK GROVE BLVD	59.48	0	0	72
LAGUNA SPRINGS DR, ELK GROVE BLVD TO CIVIC CENTER DR	63.49	0	60	168
LAGUNA SPRINGS DR, CIVIC CENTER DR TO LOTZ PARKWAY	62.54	0	0	136
LAGUNA SPRINGS DR, SOUTH OF LOTZ PARKWAY	52.58	0	0	0
LOTZ PARKWAY, BIG HORN BLVD TO LAGUNA SPRINGS DR	63.47	0	66	177
LOTZ PARKWAY, EAST OF LAGUNA SPRINGS DR	65.37	0	92	271
BIG HORN BLVD, ELK GROVE BLVD TO CIVIC CENTER DR	70.84	95	286	900
BIG HORN BLVD, SOUTH OF CIVIC CENTER DR	69.9	78	231	725
BIG HORN BLVD, SOUTH OF LOTZ PARKWAY	66.96	0	105	326
CIVIC CENTER, WEST OF BIG HORN BLVD	61.8	0	0	101
CIVIC CENTER, BIG HORN BLVD TO LAGUNA SPRINGS DR	49.51	0	0	0
MODEL CALIBRATION	MODELED	MEASURED	DIFFERENCE	ACCEPTAB
LAGUNA SPRINGS DR, CIVIC CENTER DR TO LOTZ PARKWAY	57	56.8	0.2	YES
LOTZ PARKWAY, BIG HORN BLVD TO LAGUNA SPRINGS DR	55.8	55.7	0.1	YES
BIG HORN BLVD, SOUTH OF CIVIC CENTER DR	63.8	63.4	0.4	YES
CIVIC CENTER, BIG HORN BLVD TO LAGUNA SPRINGS DR	51.3	51.2	0.1	YES
Assumes pk-hr noise levels are roughly equivalent to CNEL levels. LDA/	t=97%, MDT=2.02%,	HDT=0.98%.		

SUMMARY OF PREDICTED TRAFFIC NOISE LEVELS

	PREDICTED TRAFFIC NOISE LEVELS AT 50 FEET FROM NEAR-TRAVEL LANE CENTERLINE							TERLINE
	<u>Existing</u>		Existing Plus Project Pro		Project I	Project Increase		Plus Project
ROADWAY SEGMENT	Weekday	Saturday	Weekday	Saturday	Weekday	Saturday	Weekday	Saturday
ELK GROVE BLVD, WEST OF BIG HORN BLVD	70.44	69.39	70.48	69.46	0.04	0.07	71.62	70.47
ELK GROVE BLVD, BIG HORN BLVD TO LAGUNA SPRINGS DR	70.80	69.84	70.86	70.10	0.06	0.26	71.25	70.37
ELK GROVE BLVD, EAST OF LAGUNA SPRINGS DR	70.82	70.05	71.00	70.45	0.18	0.40	72.67	71.54
LAGUNA SPRINGS DR, NORTH OF ELK GROVE BLVD	59.82	57.37	59.90	57.61	0.08	0.24	62.46	59.48
LAGUNA SPRINGS DR, ELK GROVE BLVD TO CIVIC CENTER DR	58.69	54.79	59.24	57.02	0.55	2.23	66.71	63.49
LAGUNA SPRINGS DR, CIVIC CENTER DR TO LOTZ PARKWAY	57.57	53.80	57.85	54.94	0.28	1.14	65.90	62.54
LAGUNA SPRINGS DR, SOUTH OF LOTZ PARKWAY	54.98	49.73	54.98	49.73	0.00	0.00	57.96	52.58
LOTZ PARKWAY, BIG HORN BLVD TO LAGUNA SPRINGS DR	55.92	53.73	56.30	54.84	0.38	1.11	64.92	63.47
LOTZ PARKWAY, EAST OF LAGUNA SPRINGS DR	49.34	46.56	49.34	46.56	0.00	0.00	66.63	65.37
BIG HORN BLVD, ELK GROVE BLVD TO CIVIC CENTER DR	64.67	63.58	65.22	65.31	0.55	1.73	71.12	70.84
BIG HORN BLVD, SOUTH OF CIVIC CENTER DR	63.82	59.46	64.80	64.59	0.98	5.13	70.58	69.90
BIG HORN BLVD, SOUTH OF LOTZ PARKWAY	60.53	59.48	60.62	59.71	0.09	0.23	67.37	66.96
CIVIC CENTER, WEST OF BIG HORN BLVD	57.55	56.71	58.19	58.00	0.64	1.29	62.81	61.80
CIVIC CENTER, BIG HORN BLVD TO LAGUNA SPRINGS DR	43.64	42.30	45.09	45.29	1.45	2.99	50.98	49.51

SOUNDPLAN (v3.0) MODEL CALIBRATION

Representative Measurement Location	Noise Source	Measured Noise Levels (dBA)		Modeled Noise Levels (dBA)		Difference		Acceptable
		L _{eq}	L _{max}	L _{eq}	L _{max}	L _{eq}	L_{max}	Acc
Ventura Ranch KOA, 7400 Pine Grove	Zinlino	69.3	72.4			-0.4	0	YES
Rd., Santa Paula, CA ⁽¹⁾	Zipiiiie	09.5	72.4	68.9	72.4	0	0	YES
rta., Garita i adia, Grt	Zipline Tower Platform	73.2	75.1	72.6	74.7	-0.6	-0.4	YES
	Water slides. Amplified public address speaker at upper platform	73.3	82.4	73.3	81.7	0	-0.7	YES
	Water slides. Exit Pool.	71.2	87.3	71.6	86.6	0.4	-0.7	YES
Raging Waters, 111 Lakeside Road, San Dimas, CA ⁽²⁾	Wave Pool	80.1	82.3	79.9	81.7	-0.2	-0.6	YES
San Dimas, CA	Wave Pool mechanical bldg. vent	83.4	84.9	82.9	84.6	-0.5	-0.3	YES
	Laxy River	65.1	71.3	65.3	71.7	0.2	0.4	YES
	Water Lagoon/Play Areas	72.9	75.6	73.1	75.9	0.2	0.3	YES
3	Pool Mechanical Equipment Area	67.3	68.3	66.9	68.4	-0.4	0.1	YES
Fresno, CA ⁽³⁾	Competition Swim Meet	57.8	71.3	57.5	71.6	-0.3	0.3	YES

Notes:

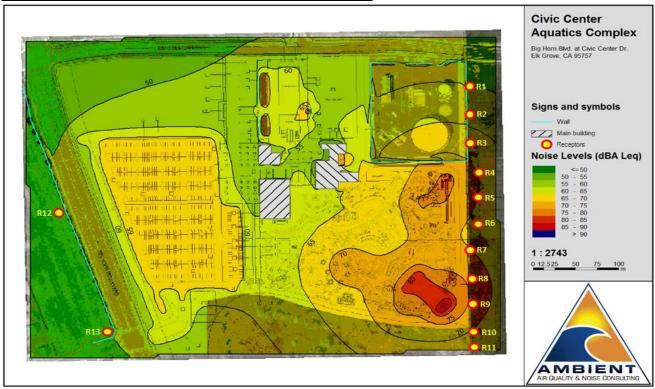
- 1. Noise measurements were conducted on May 17, 2014. Primary sources included individuals talking/yelling, cable/wheel noise. Does not include the use of amplified sound/public address systems.
- 2. Noise measurements were conducted on May 18, 2014. Primary sources included individuals talking/yelling, background amplified music, and public address systems.
- 3. Noise measurements were conducted on May 3, 2014. IMX-Extreme Long Course Meet. Primary sources included individuals talking/yelling, whistles, buzzers, and amplified public address system.

PARKING LOT NOISE LEVELS

Existing Conditions										
Parking Entrance	Weekday		Saturday							
Faiking Entrance	IN			OUT						
Civic Center Drive	47	51	124	56						
Big Horn Boulevard	115	124	305	137						
Total	162	175	429	193						
	337		62	.2						
dBA Leq	58		60	0						
Cumulative Conditions										
Parking Entrance	Weekday		Satu	rday						
Parking Entrance	IN	OUT	IN	OUT						
Civic Center Drive	44	48	116	52						
Big Horn Boulevard	118	128	313	141						
Total	162	176	429	193						
	338		62	.2						
dBA Leq	58	60	0							
MODELED:			60	.1						
DIFFERENCE:			0.	1						
ACCEPTABLE:	YES									

LEQ WITHOUT MITIGATION

	EXTE	RIOR	INTE	RIOR
	1ST FL	2ND FL	1ST FL	2ND FL
1-Eastern Property Line	59.9	60.3	34.9	35.3
2-Eastern Property Line	63.7	63.9	38.7	38.9
3-Eastern Property Line	67.2	67.2	42.2	42.2
4-Eastern Property Line	70.5	70.5	45.5	45.5
5-Eastern Property Line	70.4	70.5	45.4	45.5
6-Eastern Property Line	69.2	69.3	44.2	44.3
7-Eastern Property Line	70.4	70.6	45.4	45.6
8-Eastern Property Line	72.9	73.2	47.9	48.2
9-Eastern Property Line	72.6	73.1	47.6	48.1
10-Eastern Property Line	68.9	69.3	43.9	44.3
11- Eastern Property Line	67.2	67.5	42.2	42.5
12- West of Big Horn Boulevard	52	54.6	27	29.6
13- West of Big Horn Boulevard	52.4	54.8	27.4	29.8



 $Parking\ lot\ noise\ levels\ represent\ Saturday\ pk-hr\ conditions.\ All\ locations\ are\ approximate.\ Based\ on\ site\ plan\ dated\ May\ 14,\ 2014.$

LEQ WITH MITIGATION & 8-FT BARRIER

	EXTERIOR		INTERIOR	
	1ST FL	2ND FL	1ST FL	2ND FL
1-Eastern Property Line	59.2	59.6	34.2	34.6
2-Eastern Property Line	63.1	63.3	38.1	38.3
3-Eastern Property Line	65.4	65.8	40.4	40.8
4-Eastern Property Line	61	63.8	36	38.8
5-Eastern Property Line	61.9	65.3	36.9	40.3
6-Eastern Property Line	66.8	67.4	41.8	42.4
7-Eastern Property Line	69.8	70.2	44.8	45.2
8-Eastern Property Line	64.3	67.9	39.3	42.9
9-Eastern Property Line	66.5	70.7	41.5	45.7
10-Eastern Property Line	68.1	69	43.1	44
11- Eastern Property Line	66.5	67.1	41.5	42.1
12- West of Big Horn Boulevard	51.7	54.5	26.7	29.5
13- West of Big Horn Boulevard	52	54.5	27	29.5



Parking lot noise levels represent Saturday pk-hr conditions. All locations are approximate. Based on site plan dated May 14, 2014.

LEQ WITH MITIGATION & 10-FT BARRIER

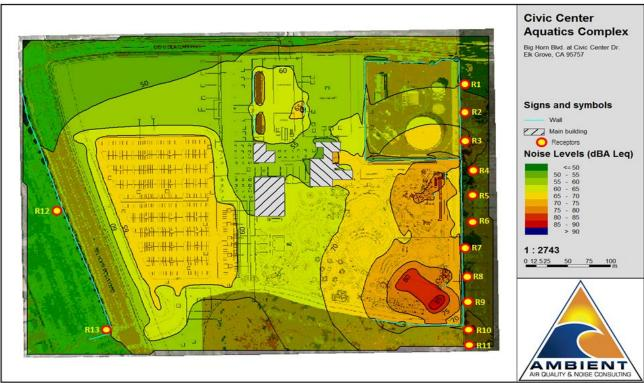
	EXTERIOR		INTERIOR	
	1ST FL	2ND FL	1ST FL	2ND FL
1-Eastern Property Line	59.2	59.6	34.2	34.6
2-Eastern Property Line	63.1	63.4	38.1	38.4
3-Eastern Property Line	65.4	65.8	40.4	40.8
4-Eastern Property Line	60.7	63.8	35.7	38.8
5-Eastern Property Line	61.5	65.3	36.5	40.3
6-Eastern Property Line	66.6	67.4	41.6	42.4
7-Eastern Property Line	69.5	70.2	44.5	45.2
8-Eastern Property Line	63	67.8	38	42.8
9-Eastern Property Line	64.5	70.7	39.5	45.7
10-Eastern Property Line	67.7	66.9	42.7	41.9
11- Eastern Property Line	66.3	66.8	41.3	41.8
12- West of Big Horn Boulevard	51.7	54.5	26.7	29.5
13- West of Big Horn Boulevard	52	54.5	27	29.5



Parking lot noise levels represent Saturday pk-hr conditions. All locations are approximate. Based on site plan dated May 14, 2014.

LEQ WITH MITIGATION & 12-FT BARRIER

	EXTERIOR		INTERIOR	
	1ST FL	2ND FL	1ST FL	2ND FL
1-Eastern Property Line	59.2	59.6	34.2	34.6
2-Eastern Property Line	63.1	63.4	38.1	38.4
3-Eastern Property Line	65.4	65.8	40.4	40.8
4-Eastern Property Line	60.4	63.8	35.4	38.8
5-Eastern Property Line	61.1	65.3	36.1	40.3
6-Eastern Property Line	66.4	67.3	41.4	42.3
7-Eastern Property Line	69.3	70.2	44.3	45.2
8-Eastern Property Line	62.9	67.2	37.9	42.2
9-Eastern Property Line	62.9	70	37.9	45
10-Eastern Property Line	67.5	68.6	42.5	43.6
11- Eastern Property Line	66.1	66.7	41.1	41.7
12- West of Big Horn Boulevard	51.7	54.5	26.7	29.5
13- West of Big Horn Boulevard	52	54.5	27	29.5



Parking lot noise levels represent Saturday pk-hr conditions. All locations are approximate. Based on site plan dated May 14, 2014.

LMAX WITHOUT MITIGATION

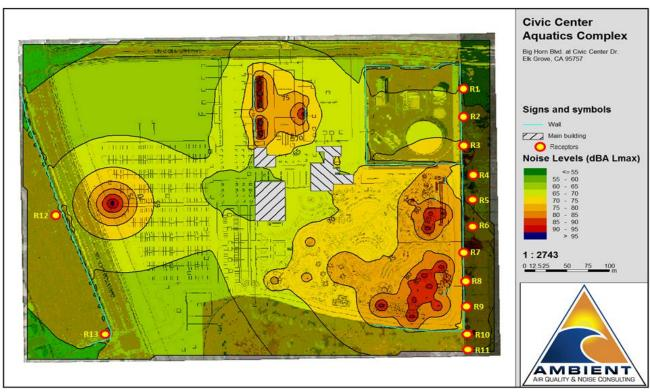
	EXTE	RIOR
	1ST FL	2ND FL
1-Eastern Property Line	68.4	68.9
2-Eastern Property Line	72	72.2
3-Eastern Property Line	75.5	75.6
4-Eastern Property Line	78.7	78.8
5-Eastern Property Line	78.8	79.1
6-Eastern Property Line	77.9	78.2
7-Eastern Property Line	78.9	79.3
8-Eastern Property Line	80.8	81.1
9-Eastern Property Line	79.6	79.6
10-Eastern Property Line	76.3	76.5
11- Eastern Property Line	74.8	75
12- West of Big Horn Boulevard	64.6	68.5
13- West of Big Horn Boulevard	61.8	63.4



 $Parking\ lot\ noise\ levels\ represent\ Saturday\ pk-hr\ conditions.\ All\ locations\ are\ approximate.\ Based\ on\ site\ plan\ dated\ May\ 14,\ 2014.$

LMAX WITH MITIGATION & 8-FT BARRIER

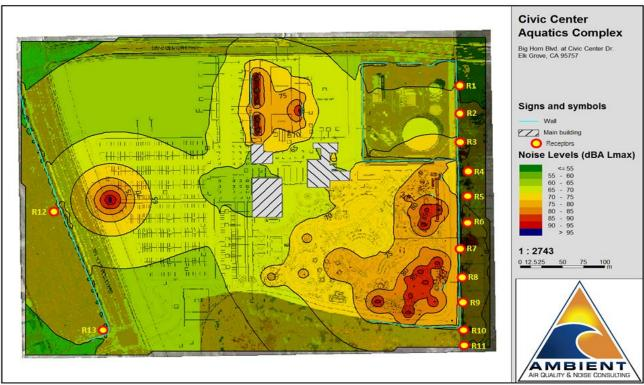
	EXTE	RIOR
	1ST FL	2ND FL
1-Eastern Property Line	63.7	64.4
2-Eastern Property Line	66.6	67.1
3-Eastern Property Line	69.3	69.9
4-Eastern Property Line	67.9	69.7
5-Eastern Property Line	69.6	72.6
6-Eastern Property Line	72.2	74.4
7-Eastern Property Line	74.1	75.9
8-Eastern Property Line	73.9	75.6
9-Eastern Property Line	72.9	74.4
10-Eastern Property Line	71.6	72.5
11- Eastern Property Line	70.3	70.8
12- West of Big Horn Boulevard	64	68.2
13- West of Big Horn Boulevard	60.2	61.7



Parking lot noise levels represent Saturday pk-hr conditions. All locations are approximate. Based on site plan dated May 14, 2014.

LMAX WITH MITIGATION & 10-FT BARRIER

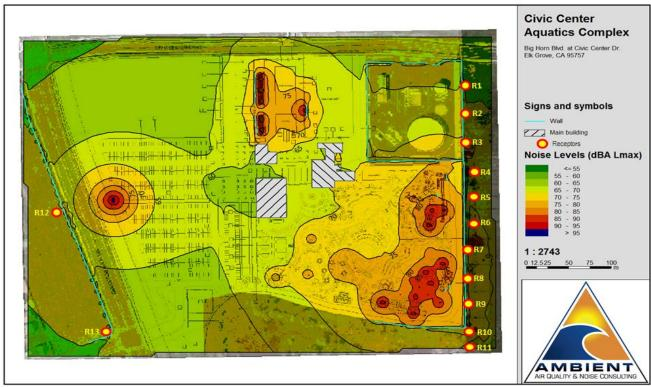
	EXTE	RIOR
	1ST FL	2ND FL
1-Eastern Property Line	63.7	64.4
2-Eastern Property Line	66.6	67.1
3-Eastern Property Line	69.3	69.9
4-Eastern Property Line	67	69.7
5-Eastern Property Line	68.4	72.2
6-Eastern Property Line	71.2	74.1
7-Eastern Property Line	73.2	75.9
8-Eastern Property Line	73.2	75.6
9-Eastern Property Line	71.9	74.4
10-Eastern Property Line	71.2	72.4
11- Eastern Property Line	70	70.6
12- West of Big Horn Boulevard	64.6	68.5
13- West of Big Horn Boulevard	61.8	63.4



Parking lot noise levels represent Saturday pk-hr conditions. All locations are approximate. Based on site plan dated May 14, 2014.

LMAX WITH MITIGATION & 12-FT BARRIER

	EXTE	RIOR
	1ST FL	2ND FL
1-Eastern Property Line	63.7	64.4
2-Eastern Property Line	66.6	67.1
3-Eastern Property Line	69.3	69.9
4-Eastern Property Line	66.1	69.2
5-Eastern Property Line	67.2	71.4
6-Eastern Property Line	70.4	73.4
7-Eastern Property Line	72.5	75
8-Eastern Property Line	72.6	74.9
9-Eastern Property Line	71.3	73.9
10-Eastern Property Line	70.7	72.1
11- Eastern Property Line	69.6	70.5
12- West of Big Horn Boulevard	64.6	68.5
13- West of Big Horn Boulevard	61.8	63.4



Parking lot noise levels represent Saturday pk-hr conditions. All locations are approximate. Based on site plan dated May 14, 2014.