RESOLUTION NO. 2023-101

A RESOLUTION OF THE CITY COUNCIL OF THE CITY OF ELK GROVE APPROVING THE FINAL MAP FOR SOUZA DAIRY, UNIT 5 (SUBDIVISION NO. 13-030-05) AND AUTHORIZING THE CITY MANAGER TO EXECUTE THE SUBDIVISION IMPROVEMENT AGREEMENT AND PUBLIC IMPROVEMENT AGREEMENT (CEQA EXEMPT)

WHEREAS, the City of Elk Grove City Council approved the Large Lot Tentative Subdivision Map and the Small Lot Tentative Subdivision Map (TSM) for the Souza Dairy Subdivision Project on August 12, 2015, and subsequently made a finding of Substantial Conformance to the TSM on August 4, 2021; and

WHEREAS, staff has reviewed the Final Map for Souza Dairy, Unit 5 (Subdivision No. 13-030-05) and finds it technically correct and that all applicable Final Map conditions of approval have been satisfied; and

WHEREAS, a Public Improvement Agreement and a Subdivision Improvement Agreement for the Final Map have been approved by the City Attorney and bonds have been posted to the City for the construction of the required improvements; and

WHEREAS, the Final Map is statutorily exempt from the California Environmental Quality Act (CEQA) Statutory Exemptions, Title 14 of the California Code of Regulations Section 15268(b)(3) Ministerial Projects, Approval of Final Subdivision Maps, and a Notice of Exemption will be filed with the Sacramento County Recorder after the filing of this map.

NOW, THEREFORE, BE IT RESOLVED that the City Council of the City of Elk Grove hereby:

- 1) Finds the location and configuration of the lots to be created by the Final Map for Souza Dairy, Unit 5 (Subdivision No. 13-030-05) substantially comply with the previously-approved Tentative Subdivision Map; and
- 2) Finds the Final Map is statutorily exempt from the California Environmental Quality Act (CEQA), Statutory Exemptions, Title 14 of the California Code of Regulations Section 15268(b)(3) Ministerial projects, Approval of Final Subdivision Maps; and
- 3) Pursuant to Government Code Section 66458, approves the Final Map for Souza Dairy, Unit 5 (Subdivision No. 13-030-05), a copy of which is hereby attached as Exhibit A and made part of this Resolution, and directs the City Clerk to transmit the Final Map to the County Recorder of the County of Sacramento for filing; and
- 4) Authorizes the City Manager to execute the Public Improvement Agreement by and between the City of Elk Grove and 60 Acre Construction LLC and the Subdivision Improvement Agreement by and between the City of Elk Grove and KB Home Sacramento, in substantially the forms presented.

PASSED AND ADOPTED by the City Council of the City of Elk Grove this 10^{th} day of May 2023

BOBBIE SINGH-ALLEN, MAYOR of the CITY OF ELK GROVE

ATTEST:

ASON LINDGREN, CITY CLERK

APPROVED AS TO FORM:

JÓNATHAN P. HOBBS, CITY ATTORNEY

EXHIBIT A

OWNER'S STATEMENT

THE UNDERSIGNED HEREBY CONSENT TO THE PREPARATION AND FILING OF THIS FINAL MAP OF SUBDIVISION NO. 13-030.05 SOUZA DAIRY UNIT 5 AND OFFERS FOR DEDICATION AND DOES HEREBY DEDICATE THE FOLLOWING:

THE REAL PROPERTY DESCRIBED BELOW IS DEDICATED IN FEE FOR PUBLIC PURPOSES: PURSUANT TO THE PROVISION OF SECTION 7050 OF THE GOVERNMENT CODE WE HEREBY IRREVOCABLY OFFER FOR DEDICATION IN FEE SIMPLE LOTS EE, FF, GG, HH, II, AND JJ TO THE CITY OF ELK GROVE,

THE REAL PROPERTY DESCRIBED BELOW IS DEDICATED AS EASEMENTS FOR PUBLIC PURPOSES:

TO THE CITY OF ELK GROVE FOR PUBLIC USE, BIG HORN BOULEVARD, TARAK DRIVE, RASHMI DRIVE, NORTH SOLVITA WAY, WEST SOLVITA WAY, SOLVITA WAY, TEMPEST WAY, AND MARIBEL WAY WITHIN THE BOUNDARIES OF THE MAP SHOWN HEREON FOR PUBLIC STREET PURPOSES, SUBJECT TO

AN EASEMENT FOR PUBLIC UTILITY FOR PLANTING AND MAINTAINING TREES, INSTALLATION AND MAINTENANCE OF ELECTROLIERS, TRAFFIC CONTROL DEVICES, WATER AND GAS PIPES, AND FOR UNDERGROUND WIRES AND CONDUITS FOR ELECTRICAL, TELEPHONE AND TELEVISION SERVICES, TOGETHER WITH ANY AND ALL APPUNTENANCES PERTAINING THERETO ON, OVER, UNDER AND ACROSS LOTS EE, FF, GG, HH, II, AND JJ, AND THOSE TWELVE AND ONE-HALF FEET WIDE (12.5) AND TWENTY FEET WIDE (20') STRIPS OF LAND LYING ADJACENT TO THE PUBLIC RIGHT-OF-WAYS AS SHOWN HEREON AND DESIGNATED AS "PUBLIC UTILITY EASEMENT" (P.U.E.).

RIGHT OF WAY AND EASEMENTS ON BEHALF OF THE PUBLIC FOR THE USE OF A PEDESTRIAN WALKWAY ON, OVER AND ACROSS THOSE STRIPS OF LAND ELEVEN FEET WIDE (11) SHOWN HEREON AND DESIGNATED PEDESTRIAN EASEMENT (P.E.)

TO THE CITY OF ELK GROVE AN EASEMENT FOR VISIBILITY TO BE KEPT FREE FROM SIGNS, HEDGES, STRUCTURES, NATURAL GROWTH, FENCES OR OTHER OBSTRUCTIONS TO THE VIEW HIGHER THAN TWO FEET SIX INCHES (2-6) ABOVE THE NEAREST PAVEMENT SURFACE WITHIN THE AREA OVER AND ACROSS THAT LAND DESIGNATED HEREON AS "VISIBILITY EASEMENT" (V.E.).

THE FOLLOWING IS A DEDICATION OF ACCESS RIGHTS: THE EXCLUSIVE RIGHT OF VEHICULAR INGRESS AND/OR EGRESS IS GRANTED TO THE CITY OF ELK GROVE ACROSS THE LOT LINES SHOWN HEREON AND DESIGNATED "NO INGRESS OR EGRESS RIGHT LINE."(IIIII)

KB HOME SACRAMENTO, INC. A CALIFORNIA CORPORATION UP Planning

NOTARY'S ACKNOWLEDGMENT

A NOTARY PUBLIC OR OTHER OFFICER COMPLETING THIS CERTIFICATE VERIFIES ONLY THE IDENTITY OF THE INDIVIDUAL WHO SIGNED THE DOCUMENT TO WHICH THIS CERTIFICATE IS ATTACHED, AND NOT THE TRUTHFULNESS, ACCURACY OR VALIDITY OF THAT DOCUMENT.

STATE OF CALIFORNIA

COUNTY OF PLACEY

ONTOWCH 16 7023 BEFORE ME TIFFORU Recter

A NOTARY PUBLIC

PERSONALLY APPEARED WHO PROVED TO ME ON THE BASIS OF SATISFACTORY EVIDENCE TO BE THE PERSON(S) WHOSE NAME(S) IS/ARE SUBSCRIBED TO THE WITHIN INSTRUMENT AND ACKNOWLEDGED TO ME THAT HEISHEITHEY EXECUTED THE SAME IN HISHERTHEIR AUTHORIZED CAPACITY(IES), AND THAT BY HIS/HER/THEIR SIGNATURE(S) ON THE INSTRUMENT THE PERSON(S), OR THE ENTITY UPON BEHALF OF WHICH THE PERSON(S) ACTED, EXECUTED THE INSTRUMENT.

I CERTIFY UNDER PENALTY OF PERJURY UNDER THE LAWS OF THE STATE OF CALIFORNIA THAT THE FOREGOING PARAGRAPH IS TRUE AND CORRECT

WITNESS MY HAND AND OFFICIAL SEAL

Tiffanu Reder

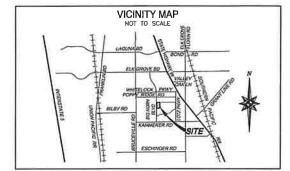
MY PRINCIPAL PLACE OF BUSINESS IS PION PY

MY COMMISSION EXPIRES: OCT. 23 2025 MY COMMISSION NUMBER: 2379 LIGO

COUNTY

PAUL FERGUSON, JR., P.L.S. 9285 EXPIRATION DATE: MARCH 31, 2024

3/2/2023



SURVEYOR'S STATEMENT

THIS MAP WAS PREPARED BY ME OR UNDER MY DIRECTION AND IS BASED UPON A FIELD SURVEY IN CONFORMANCE WITH THE REQUIREMENTS OF THE SUBDIVISION MAP ACT AND LOCAL ORDINANCE AT THE REQUEST OF SOUZA DAIRY LIMITED PARTNERSHIP, IN JULY 2018. I HEREBY STATE THAT ALL THE MONUMENTS ARE OF THE CHARACTER AND OCCUPY THE POSITIONS INDICATED OR THAT THEY WILL BE SET IN THOSE POSITIONS BEFORE DECEMBER 31, 2024, AND THAT THE MONUMENTS ARE, OR WILL BE, SUFFICIENT TO ENABLE THE SURVEY TO BE RETRACED AND THAT THIS FINAL MAP SUBSTANTIALLY CONFORMS TO THE CONDITIONALLY APPROVED TENTATIVE MAP.

THE SUBDIVISION WITHIN THE HEAVY BORDER CONTAINS 21,657± ACRES, CONSISTING OF 123 RESIDENTIAL LOTS TOTALING 13,229± ACRES, 6 LANDSCAPE LOTS TOTALING 2,480± ACRES, AND STREET RIGHT-OF-WAY TOTALING 5.947± ACRES.

MACKAY & SOMPS CIVIL ENGINEERS, INC.

CITY SURVEYOR'S STATEMENT

I HEREBY STATE THAT I HAVE EXAMINED THIS FINAL MAP OF SUBDIVISION NO. 13-030,05, SOUZA DAIRY UNIT 5, AND FIND IT TO BE TECHNICALLY CORRECT.



JOCELYN L. LIMAS LS NO 9596 REGISTRATION EXPIRES: 03-31-2025

DATE.			
DATE:			

CITY ENGINEER'S STATEMENT

LHERERY STATE THAT I HAVE EXAMINED THIS FINAL MAP OF SURDIVISION NO. 13-030 05. SOUZA DAIRY UNIT 5 AND FIND THAT IT SUBSTANTIALLY COMPLIES WITH THE TENTATIVE MAP APPROVED BY THE CITY COUNCIL OF THE CITY OF ELK GROVE ON AUGUST 12, 2015, AND ANY APPROVED ALTERATIONS THEREOF: THAT ALL APPLICABLE PROVISIONS OF THE SUBDIVISION MAP ACT AND LOCAL ORDINANCES HAVE BEEN



JEFFREY R. WERNER CITY ENGINEER, CITY OF ELK GROVE R.C.F. NO. 79066 EXPIRATION DATE: 3-31-24

TE-		

CITY CLERK'S STATEMENT

I, JASON LINDGREN, CITY CLERK OF THE CITY OF ELK GROVE, HEREBY STATE THAT THE CITY COUNCIL OF THE CITY OF FLK GROVE HAS APPROVED THIS FINAL MAP OF SURDIVISION NO. 13-030.05 SOLIZA DAIRY UNIT 5, ACCEPTED ON BEHALF OF THE PUBLIC, SUBJECT TO IMPROVEMENT, BIG HORN BOULEVARD, TARAK DRIVE, RASHMI DRIVE, NORTH SOLVITA WAY, WEST SOLVITA WAY, SOUTH SOLVITA WAY, TEMPEST WAY, AND MARIBEL WAY FOR PUBLIC STREET PURPOSES, ACCEPTED THE PUBLIC UTILITY EASEMENTS, PEDESTRIAN EASEMENTS AND VISIBILITY EASEMENTS, ACCEPTED THE DEDICATION OF THE INGRESS AND EGRESS RIGHTS, AND CONSENT TO THE IRREVOCABLE OFFER OF DEDICATION IN FEE SIMPLE ALL AS OFFERED HEREON AND HAS APPROVED THE ABANDONMENT OF THE EASEMENTS LISTED HEREON.



JASON LINDGREN, CITY CLERK CITY OF ELK GROVE, CALIFORNIA

RECORDER'S STATEMENT

FILED THIS DAY OF PAGE AT THE REQUEST O INCLUDED IN THIS FINAL MAP BEING VEST	, 2023, AT,M. IN BOOK F MACKAY & SOMPS CIVIL ENGINEERS, INC. TIT	LΕ
NO	ON FILE IN THIS OFFICE.	
RECORDER OF SACRAMENTO COUNTY STATE OF CALIFORNIA	DOCUMENT NO.:	
BY	FEE\$	

SUBDIVISION NO. 13-030.05

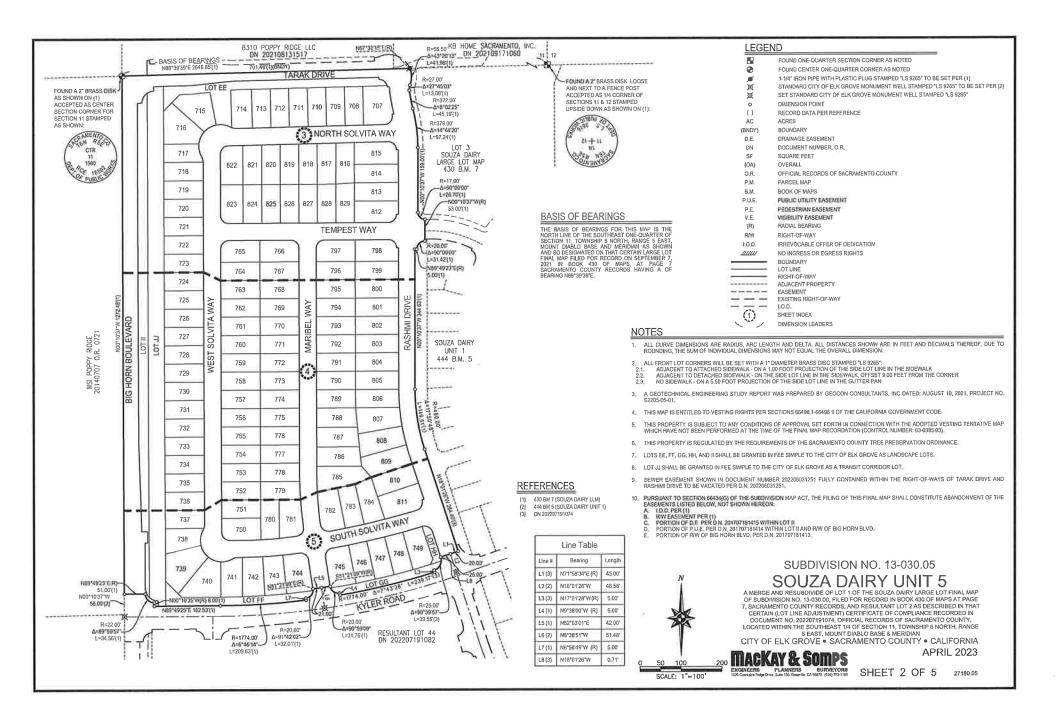
SOUZA DAIRY UNIT 5

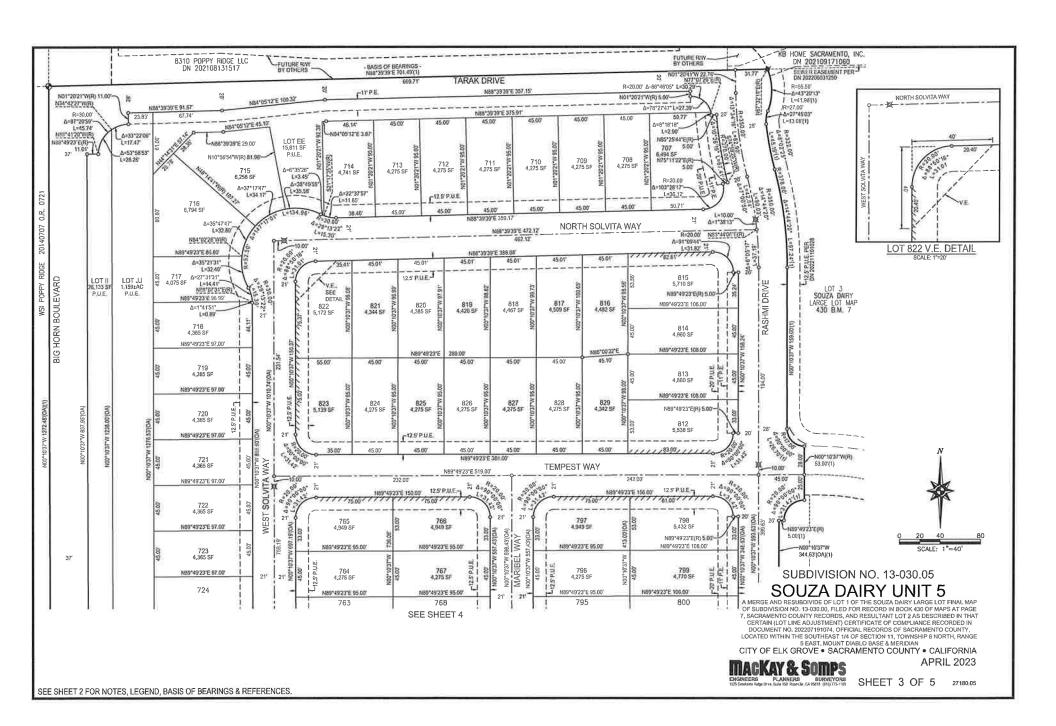
A MERGE AND RESUBDIVIDE OF LOT 1 OF THE SOUZA DAIRY LARGE LOT FINAL MAP OF SUBDIVISION NO. 13-030.00, FILED FOR RECORD IN BOOK 430 OF MAPS AT PAGE SACRAMENTO COUNTY RECORDS, AND RESULTANT LOT 2 AS DESCRIBED IN THAT CERTAIN (LOT LINE ADJUSTMENT) CERTIFICATE OF COMPLIANCE RECORDED IN DOCUMENT NO. 202207191074, OFFICIAL RECORDS OF SACRAMENTO COUNTY, LOCATED WITHIN THE SOUTHEAST 1/4 OF SECTION 11, TOWNSHIP 6 NORTH, RANGE 5 EAST, MOUNT DIABLO BASE & MERIDIAN

CITY OF ELK GROVE . SACRAMENTO COUNTY . CALIFORNIA **APRIL 2023**

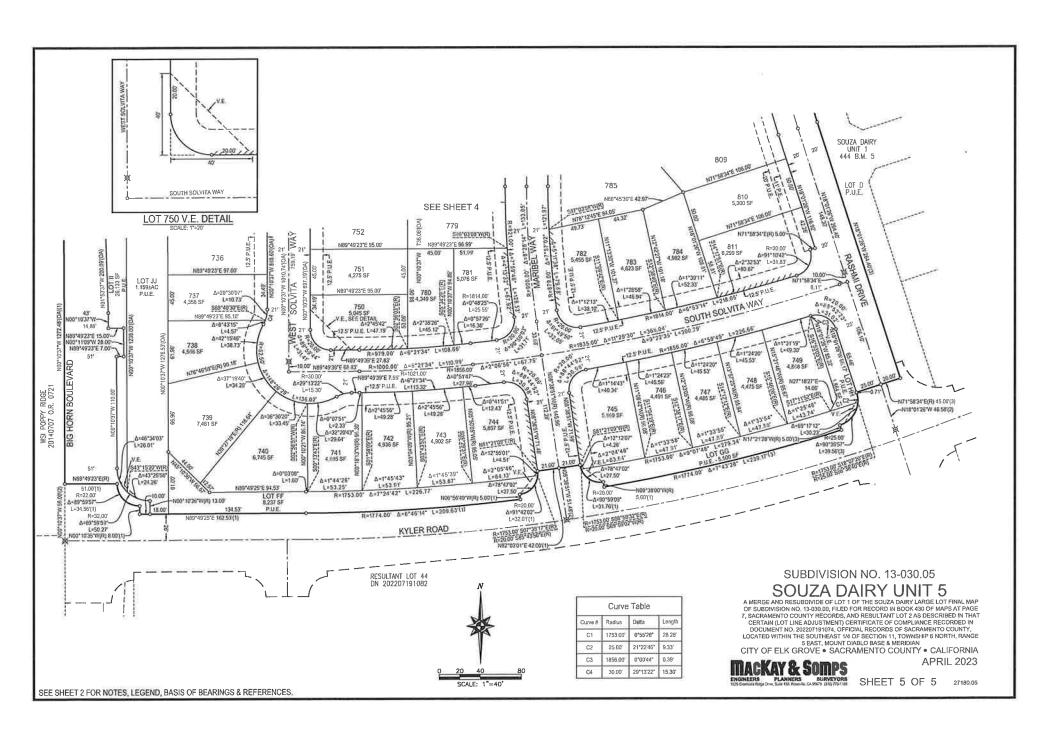


OF MAPS, AT





	TOP!	- SPEA	UEEE				
37'	N89°49'23"E 97.00" 723	764 SEE S	HEET 3 767		796	799	
200	724 4,365 SF	N89*49'23*E 95,00'	N89°49'23"E 95,00' 21"	21"	N89*49'23"E 95,00'	N89°49'23"E 106.00' 20' 20'	
	N89°49'23'E 97,00'	763	8 768	8	795	800	
	45	4,275 SF	4,275 SF 49	45	4,275 SF \$\frac{1}{2}\$ NB9°49'23"E 95.00'	7 4,770 SF \$\forall \text{\text{\$\forall }} \text{N89°49'23"E 106.00'}	
4500	725 4,365 SF	N89°49'23"E 95,00'	N89°49'23"E 95.00'		ND9 49 23 E 95.00	1405 4523 E 100/00	
	N89*49'23'E 97.00'	762 4,275 SF	8 769 8 4,275 SF 4	45,00	794 4,275 SF	801 4,770 SF	N/11
	726	N89°49'23"E 95.00'	N69°49'23"E 95 00'		N89°49'23"E 95 00'	N89°49'23"E 106.00'	LOT D
100	4,365 SF		370	6	702	M89°49'23'E 106.00' M89°49'23'E 106.00'	P.U.E.
ASTON DA)	N89*4923*E 97.00	761 4,275 SF	8 770 B 4,275 SF \$	45,0	793 4,275 SF	4,770 SF	20.103
705-107-W-1272-4-128-400-107-W-1272-4-128-400-107-107-107-107-107-107-107-107-107-1	727 4,365 SF	N89°49'23"E 95.00'	N89°49'23"E 95,00'	-	N89°49'23"E 95.00'	N89°49'23"E 106.00'	2
W1601" W1601 W	N89*49723*E 97.00	760	8 771 8 4.275 SF 4.275 SF	0000	792 4,275 SF	803 4,770 SF	DAIRY M. 5
N000-10	- 15 45	4,275 SF N89°49'23*E 95.00'	N89°49'23"E 95,00'	4	N89°49'23"E 95.00'	N89°49'23"E 106,00'	SOUZA DA UNIT 1 444 B.M
NOO	728 a S 4 365 SF 55	h.		-	[-1] [W	m, m, l, l	Sonos
	N89*4923*E 97.00'	759 1 4,275 SF	772 7: 8 4,275 SF 15 4	45.00	791 4,275 SF	804 4,770 SF 28 28 28 28 28 28 28 28 28 28 28 28 28	
RD KD	729 S 4,365 SF	N89°49'23"E 95,00'	N89°49'23"E 95 00"		N89*4923"E 95,00"	N89°49'23'E 106,00'	
RN BOULEVARD	T	I 758 ₹ 8	00 773 00 00 00 00 00 00 00 00 00 00 00 00 00	80	790	N89°49'23'E 106,00' - WHY	
BOON I	N89*4923°E 97.00' VOIJS 158 A. LEGI VOIJS	4,275 SF 0.90	4,275 SF 42,25 SF A-7.1	45.1	4,275 SF 8	4,770 SF	
LOT II LOT JJ \$	730 4,365 SF	N99°49'23"E 95.00' ₹	N89°49'23'E 95.00' A. L. C.O. O.O.	0'37"W	N89°49'23°E 95.00'	N89*4923°E 106.00'	†
WSI POPPY RIDGE 20140707 0.R. 0721	N89°49'23'E 97.00' E.01.00 50	757 (5) 4,275 SF 60	8 774 000 4,275 SF 49	N00°1	789 4,275 SF	806 4,798 SF Δ=4*53*42*	200
E-11.0707 S.H. S.I.Z. M	731	NB9*49'23"€ 95.00"	N89°49'23"E 95 00'		N89°49'23'E 95.00'	L=44.43 1	480.0
98	4,365 SF		8 775 8 WW 4,275 SF \$			S81'55-407W(R) 1 20 00 00	D0
	N80.4353.E 84.00.	756 4,275 SF	8 775 4,275 SF SF SF	47,85	788 4,657 SF	807 A=5'0233" L=45.76 1 1 2 17	17 - 50 'AB.
200.	732 4,365 SF \$ 100 Negr4922 £ 97.00	N89*49'23'E 95.00'	N89°49'23'E 95.00'	-	N89"49'23"E 99.65"	80 48 1 1 1 1 1 1 1 1 1 1 1 1 1 1 1 1 1 1	N
	N99*49'23'E 97.00' S	765	8 776 8 9 4 4,275 SF 9	92	1 787 差		149.574
	PT SC	4,275 SF N89°49'23"E 95,00'	N89°49'23"E 95 00'	47.	4,880 SF		
37' 0	733 4,365 SF	1103 40 20 2 30 00	100 1020 20000	-	N89*49'23"E 104,36"	5,928 SF 1074*38*12*E(R) 116:33*	\ \ \ \ \ \ \ \ \ \ \ \ \ \ \ \ \ \ \
-	N89°49'23°E 97.00'	754 4,275 SF	8 777 8 4 4 275 SF 4	585	786 5.102 SF	M14,30 T	O Harris
.00	734	N89°49'23°E 95 00'	N89°49'23"E 95.00'	4	N69749237E 108 967	5,923 SF	0 20 40 80
199	4,365 SF \$	753	778 8 4 276 SF	10	785	N41701837W 36.24* 108.00	SCALE: 1"=40"
3.(OA)	1 9	4,275 SF	Δ=0"5807"	A S	6,088 SF 0=2*4524* N66*45'30"E 42.97		\\\\\\\\\\\\\\\\\\\\\\\\\\\\\\\\\\\\\\
N 200.0	735 4,365 SF	N69*49 23*E 95,00*	N89°49'23'E 95.13'	97.(0	SET 0355 NED 4030 E 4230	\ COUZA	DAIRY UNIT 5
1.23.37.1	N897497237E 97.007	752 4,275 SF	8 779 6-2'48'08' 1 21'	21'	1973	A MERGE AND RESUBDIVIDE OF	FILOT 1 OF THE SOUZA DAIRY LARGE LOT FINAL MAP FILED FOR RECORD IN BOOK 430 OF MAPS AT PAGE
, 10N	736	N89*4923*E 95.00*	\$86*0306*W(R) N89*4923*E 96,99	17.02	783	7, SACRAMENTO COUNTY RECO CERTAIN (LOT LINE ADJUSTM	PRDS, AND RESULTANT LOT 2 AS DESCRIBED IN THAT ENT) CERTIFICATE OF COMPLIANCE RECORDED IN
450	4,365 SF		\$88*8308*W(F) 00 10 10 10 10 10 10 1	Tage .	1	LOCATED WITHIN THE SOUTHER	'4, OFFICIAL RECORDS OF SACRAMENTO COUNTY, AST 1/4 OF SECTION 11, TOWNSHIP 5 NORTH, RANGE DUNT DIABLO BASE & MERIDIAN
	N89*49/23*E 97.00' 21'	751	790	000		CITY OF ELK GROVE • S	SACRAMENTO COUNTY • CALIFORNIA
T T T	., £ i 1 1	I SEE S HI	EET5	Re\$70	}	MACKAY & SOM ENGINEERS PLANKES BURY. 125 Credit Ray Day 5 July 10 Roserie CA 9977 (1)	PS PS CHEET 4 OF 5
SEE SHEET 2 FOR NOTES, LEGEND, BASIS OF BEARI	NGS & REFERENCES.					1025 Creekside Robje Drive, Suito 150 Roberde, CA 95678 (918	SHEET 4 OF 5 27180.05



CERTIFICATION ELK GROVE CITY COUNCIL RESOLUTION NO. 2023-101

STATE OF CALIFORNIA)	
COUNTY OF SACRAMENTO)	ss
CITY OF ELK GROVE)	

I, Jason Lindgren, City Clerk of the City of Elk Grove, California, do hereby certify that the foregoing resolution was duly introduced, approved, and adopted by the City Council of the City of Elk Grove at a regular meeting of said Council held on May 10, 2023 by the following vote:

AYES: COUNCILMEMBERS: Singh-Allen, Spease, Brewer, Robles, Suen

NOES: COUNCILMEMBERS: None

ABSTAIN: COUNCILMEMBERS: None

ABSENT: COUNCILMEMBERS: None

Jason Lindgren, City Clerk City of Elk Grove, California